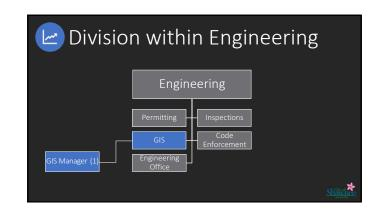


Zach Davis, GIS Manager

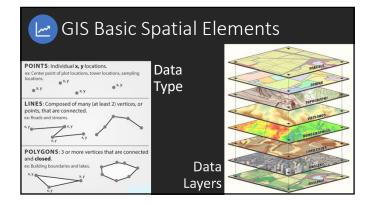


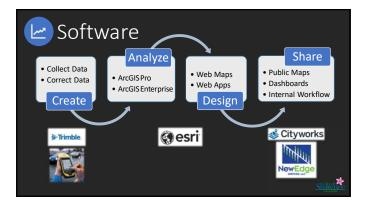
## What is GIS?

- GIS Geographic Information Systems
  - Computerized mapping system that creates, collects, stores, analyzes, and visually displays spatial data – online & on paper
  - "Digitally mapping the physical world"

		Address 2 cm	eriero-1-1
topet May next makes	Yes 5.8 impry	they into them	Pobrykaw: Labels
5.5M A.9.F (1	n 🕹 i 100 🗯 🚥	manifer   all En	S. Hitten
fites 1111 man	nate by Baseng Add	Sent South 5	CO. Co. Marrie
- ET Cap Page		- beduald b	and Shink Line
Chicard Include	4 int	100	- N.
and and a second se	A Cheve M		
Canal P	-	S	
600/40			Charles .
E CI W / H	2016	and the second second	
Drawing Online	L. Maria	Contraction Providence	
3.5om			
10 Lapes		-	
(D Law)			and the second s
a Basis	And Address of the owned		
Total Properties		- 10 I	and the second second
1.1		A STREET WITH STREET	1 2 2 2 2
	Contraction of the second	the second se	2
1.2		Contraction of the local division of the loc	The second s
		1000 1000	
Ô			ALCO LOCAL PL
ů.			UN Service
0		The state of the	
A-	The second se	And A statements and	And a second
0	and the second second		
+ Tak	and the second s		
			100
+ 2 On Non Wit proved	A AMERICA		- paid
		Contraction and	
12 10,000	1 1078-0	CONTRACTOR OF TAXABLE	The second second
		*. ANT 11 Y 1, 1910	
* # Week202	III Book N. III availab		
	Aug. 22	darkan Tajára (A) interes 🥂	Winter II I
2 their Surgestic Mar.	, improve / descents from	metter" Any Name (app) Tables	And Description (1942) Serie Pre-
S2 Wood Hitches	3 THEOR ADDRESS	MARK CHE	Contraction of the second s
Constitution Database	A NETWORK ADDRESSED	0.000	

\*





### CityWorks & NewEdge

### • CityWorks

- Condition Assessment & Reporting
- Service Request & Maintenance Scheduling
- Work Order Management
- Regulatory Compliance
- NewEdge
- Integration across Divisions & Software Platforms \_\_\_\_

# 굗 What We Map

- Infrastructure Inventory
- Planning & Development
- Floodplain Management
- Permits/Inspections
- Code Enforcement Cases
- Emergency Management Emergency Services
- Sanitation Services
- ... and much more



# What We Map (cont.) 911 Address Mapping ALL residences & businesses inside City limits Collaboration with Permitting/Inspections to ensure valid & compliant addresses Ensuring 911 GIS Data is compliant with future NG-911 Oklahoma Standard

